




Mathematics Quarter 1 – Module 6: Illustrating a Rectangular Coordinate System



CO_Q1_Mathematics8_M6

Mathematics – Grade 8
Alternative Delivery Mode
Quarter 1 – Module 6 Illustrating a Rectangular Coordinate System
First Edition, 2020

Republic Act 8293, section 176 states that: No copyright shall subsist in any work of the Government of the Philippines. However, prior approval of the government agency or office wherein the work is created shall be necessary for exploitation of such work for profit. Such agency or office may, among other things, impose as a condition the payment of royalties.

Borrowed materials (i.e., songs, stories, poems, pictures, photos, brand names, trademarks, etc.) included in this book are owned by their respective copyright holders. Every effort has been exerted to locate and seek permission to use these materials from their respective copyright owners. The publisher and authors do not represent nor claim ownership over them.

Published by the Department of Education Secretary: Leonor Magtolis Briones

Undersecretary: Diosdado M. San Antonio

Development Team of the Module

Writers: Jayson Karl D. Dumas, Vincent Butch S. Embolode, Emmanuel S.

Saga

Language Editor: Merjorie G. Dalagan

Layout Evaluator: Jake D. Fraga

Content Evaluator: Alsie Mae M. Perolino

Reviewers: Rhea J. Yparraguirre , Nilo B. Montaño, Lilibeth S. Apat, Liwayway

J. Lubang, Rhodora C. Luga, Lee C. Apas, Jenny O. Pendica,

Illustrators: Jayson Karl D. Dumas, Vincent Butch S. Embolode

Layout Artists: Jayson Karl D. Dumas, Vincent Butch S. Embolode, Emmanuel S.

Saga, Jake D. Fraga

Management Team: Francis Cesar B. Bringas, Isidro M. Biol, Jr., Maripaz F. Magno,

Josephine Chonie M. Obseñares, Josita B. Carmen, Celsa A. Casa, Regina Euann A. Puerto, Bryan L. Arreo, Lieu Gee Keeshia C.

Guillen, Claire Ann P. Gonzaga, Leopardo P. Cortes

Printed in the Philippines by $_$	
------------------------------------	--

Department of Education – Caraga Region

Office Address: Learning Resource Management Section (LRMS)

J.P. Rosales Avenue, Butuan City, Philippines 8600

Tel. No./Telefax No.: (085) 342-8207 / (085) 342-5969 E-mail Address: caraga@deped.gov.ph

Mathematics Quarter 1 – Module 6: "Illustrating a Rectangular Coordinate System"





This module was designed and written for you to answer the activity you've missed while you are away from school. It is here to help you master rectangular coordinate system and its uses. The scope of this module permits it to be used in many different learning situations. The language used recognizes your diversity and diverse vocabulary level. The lessons are arranged to follow the standard sequence of the course. But the order in which you read them can be changed to correspond with the textbook you are now using.

This module contains:

Lesson 1- The Rectangular Coordinate System

After going through this module, you are expected to:

- 1. define the Rectangular Coordinate System and other related terms:
- 2. plot the point on a coordinate plane;
- 3. give the coordinates of a given point on a coordinate plane; and
- 4. use the concepts of coordinate plane in solving real-life problems.



What I Know

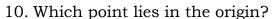
Directions: Choose the letter of the correct answer and write it on your answer sheet.

1.	What is a Rectangular Coordinate System?		
	A. It is a coordinate system that is tB. It is a coordinate system that is tC. It is a coordinate system that is tpoint by using a single number.D. It is a coordinate system that is tnumber lines that meet at a point	used for graphing linear functions used to determine the location of a composed of two perpendicular	
2.	How many quadrants does a Rectan A. 2 B. 4	gular Coordinate System have? C. 6 D. 8	
3.	Which among these mathematicians after? A. Euclid B. Pythagoras	was the Cartesian Plane named C. Blaise Pascal D. Rene Descartes	
4.	What do you call the vertical number A. y-axis B. x-axis	r line in the Cartesian plane? C. origin D. quadrant	
5.			
6.	The coordinates of the origin in the A. $(0,1)$ B. $(1,0)$	coordinate plane are C. (0,0) D. (1,1)	
7.	Point (3, 4) is an example of A. an abscissa B. an ordered pair	C. an ordinate D. a point of origin	

- 8. Which of the following is true about the point (8, 1)?
 - A. It lies in Quadrant I.
 - B. It lies in Quadrant II.
 - C. It lies in both Quadrant II and III.
 - D. Both statements A and C are correct.

For numbers 9-12, use Figure 1 on the right.

- 9. Which of the following is true about the points in *Figure 1*?
 - A. Point D lies in the y-axis.
 - B. Point C has all positive coordinates.
 - C. Point G has all negative coordinates.
 - D. Points A and B are located in Quadrant III.



A. D

C. F

-10

B. E

- D. H
- 11. Which points lie in Quadrant II?
 - A. A, B

C. D, G

B. C, D

- D. E, H
- 12. Which of the following illustrates the coordinates of point G?
 - A. (-7,8)

- C. (-8,7)
- B. (-8,-7)
- D. (8,-7)

For items 13-15, refer to Figure 2.

- 13. At what location is the butterfly located?
 - A. (5,6)

C. (6,5)

B. (-5,-6)

- D. (-6, -5)
- 14. The ant is located at what quadrant?
 - A. Quadrant I
- C. Quadrant III
- B. Quadrant II
- D. Quadrant IV
- 15. Which of the following illustrates the position of the bee?
 - A. (4,4)

C. (-4,4)

B. (4,5)

D. (-4,5)

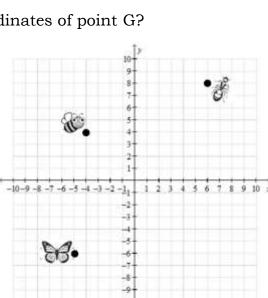


Figure 1

Figure 2

Lesson The Rectangular **Coordinate System**

Historically, maps played a vital role for travelers and explorers. This map contains vertical and horizontal lines called longitude and latitude, respectively. In this modern day, map applications and the Global Positioning System (GPS) in your mobile phone still utilize the use of horizontal and vertical lines to give you the exact location or coordinate of the place you are looking for.

In this lesson, you will learn the concept of Rectangular Coordinate System, plotting points, and locating coordinates which may help you in understanding maps, distance, economics, research and other daily activity.

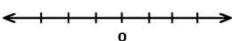


What's In

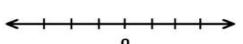
Activity: PLOT ME!

Plot the given point in the number line. Write your answer in a separate sheet of paper.

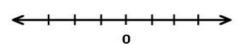


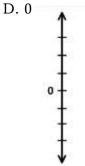



B. 3

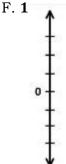


C. -1









Questions:

- 1. How were you able to locate a positive point and a negative point in the horizontal number line?
- 2. How were you able to locate a positive point and a negative point in the vertical number line?

Remember:

- The number associated with a point on the number line is called the **coordinate** of that point.
- The coordinate of the **origin** is zero.
- The coordinates of the points to the **right of the origin** on a horizontal number line and **above the origin** on a vertical number line form the set of positive integers.
- The coordinates of the points to the **left of the origin** on a horizontal number line and **below the origin** on a vertical number line form the set of negative integers.



What's New

Activity: Identifying the Location

Suppose the books in the shelf are arranged in the following manner.

	Column 1	Column 2	Column 3
Row 1		Magazines	
Row 2		English Textbooks	
Row 3	Science Textbooks		
Row 4	Math Textbooks		Language
			Textbooks

Questions:

- 1. By writing (row number, column number) how will you describe the location of the following;
 - a. Math Textbooks
 - b. Magazines
- 2. Using ordered pairs in form (row number, column number), how will you locate the others books' position on the shelf?



The activity on **Identifying the Location** allows you to write the horizontal and vertical location of the objects in ordered pair. In similar manner, points in the Rectangular Coordinate System are also written in ordered pair.

A **Rectangular Coordinate System** or also known as a Cartesian plane is named after the French mathematician **René Descartes** (1596 – 1650), who is known as the "Father of Modern Mathematics". It is composed of two perpendicular number lines, typically called the x - axis and the y - axis, respectively, that meet at a point of **origin** (0, 0) and divide the plane into four regions called **quadrants** which are numbered in sequence as Quadrant I, Quadrant II, Quadrant III, and Quadrant IV moving in a counter-clockwise direction starting from the upper right.

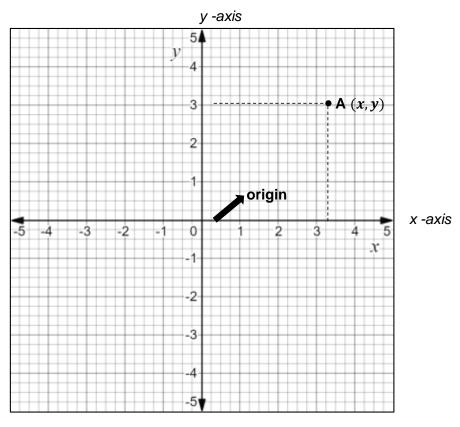


Figure 1

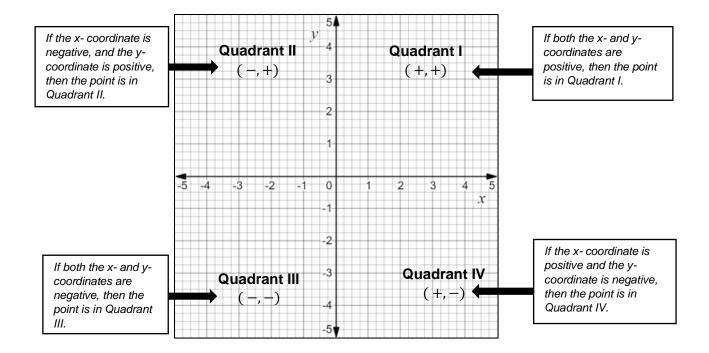
The **horizontal** number line is called the x - axis.

The **vertical** number line is called the y - axis.

The **point of intersection** of the horizontal and vertical number lines is called the **origin**.

Each point in the plane can be located using an ordered pair of numbers (x, y), where x is the **horizontal distance** and y is the **vertical distance** of the point from the **origin**. The numbers in the ordered pair are called **coordinates**. The x - value of the coordinates (x, y) of a point is also known as the **abscissa**, while the y - value is known as the **ordinate**.

The signs of the first and second coordinates of a point vary in the four quadrants as indicated below.



This means that you can easily tell which quadrant an ordered pair is located by just simply looking at the signs of the coordinates.

There are also points which lie in the x - and y - axes. The points which lie in the x - axis have coordinates (x,0) and the points which lie in the y - axis have coordinates (0,y), where x and y are real numbers. Let us explore the following examples below.

Example 1:

The points A(1,0), B(2,1), C(0,3), D(-4,2), E(-2,-3), and F(4,-4) can be plotted in the Cartesian plane as shown in the illustration in Figure 2 where:

- point A is along the x-axis;
- point B is in Quadrant I;
- point C is along the y-axis;
- point D is in Quadrant II;
- point E is in Quadrant III; and
- point F is in Quadrant IV

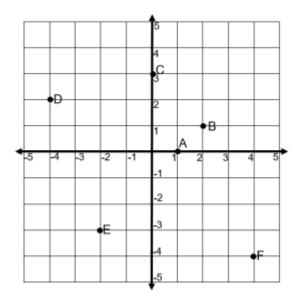


Figure 2

Remember: In naming the coordinates of a point, the first coordinate is the x – *coordinate* and second is y – *coordinate*. They can't be interchanged.

Example 2. Use the Cartesian plane in Figure 3 to find the coordinates of the following points.

a) M

b) A

c) T

d) H

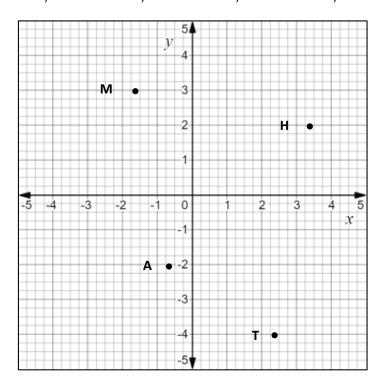


Figure 3

Answer:

- Point M is in Quadrant II. It is located 2 units to the left of the y axis and 3 units above the x axis. Hence, the coordinates of the point M is (-2,3).
- Point A is in Quadrant III. It is located 1 unit to the left of the y-axis and 2 units below the x-axis. Hence, the coordinates of the point A is (-1,-2).
- Point T is in Quadrant IV. It is located **2 units to the right of the** y axis and **4 units below the** x axis. Hence, the coordinates of the point T is (2, -4).
- Point H is in Quadrant I. The point is located **3 units to the right of the** y axis and **2 units above the** x axis. Hence, the coordinates of the point H is (3,2).

Example 3. Plot the points on the Cartesian plane and determine the quadrant. Connect each pair of consecutive points and find the perimeter of the resulting quadrilateral.

a) L (3,4)

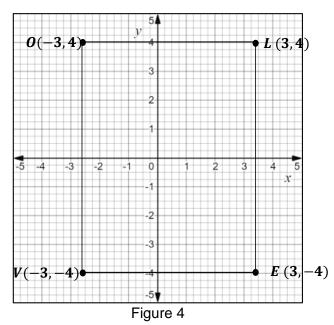
b) O (-3,4)

c) V (-3, -4)

d) E (3, -4)

Answers: Referring to the Cartesian plane in Figure 4 that follows,

- L (3,4) means that the point is located **3 units to the right of the y-axis** and **4 units above the x -axis**. Since the signs of the coordinates are both positive, point L is in **Quadrant I**.
- O (-3,4) means that the point is located **3 units to the left of the y-axis** and **4 units above the x-axis**. Since the sign of the x-coordinate or the abscissa is negative and the sign of the y-coordinate or the ordinate is positive, then point O is in **Quadrant II**.
- V(-3,-4) means that the point is located **3 units to the left of the y-axis** and **4 units below the x-axis.** Since the signs of both x-and y-coordinates are both negative, point V is in **Quadrant III.**
- E (3,-4) means that the point is **located 3 units to the right of the y-axis** and **4 units below the x-axis.** Since the sign of the x-coordinate or abscissa is positive and the sign of the y-coordinate or ordinate is negative, point E is in **Quadrant IV**.



Connecting the adjacent vertices, we see that point L, O, V, and E forms a rectangle. To find the perimeter of the rectangle, we know that:

$$P = 2L + 2W$$

Note that each interval in the Cartesian plane represents one unit of measure. This means that quadrilateral formed by the points L, O, V, E has length of 8 units and width of 6 units. Hence, the perimeter of quadrilateral LOVE is:

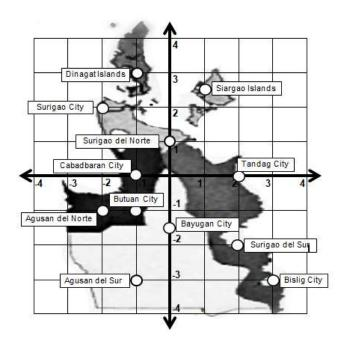
$$P = 2L + 2W$$

 $P = 2(8) + 2(6)$
 $P = 16 + 12$
 $P = 28 \text{ units}$



Activity 1: Wow Caraga!

Describe the location of each point that represents a place in Caraga Region by completing the following table. An example is done for you. Write your answer in a separate sheet of paper.

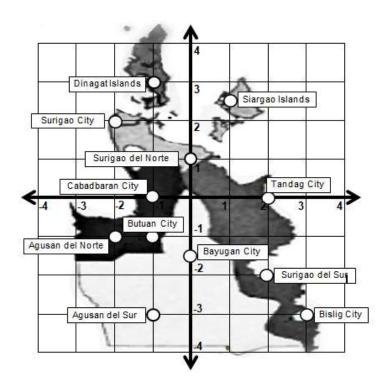


Place	COORDINATES	QUADRANT/AXIS
Example: Dinagat Islands	(-1,3)	QII
Agusan del Norte		
2. Cabadbaran City		
3. Surigao City		
4. Agusan del Sur		
5. Bislig City		
6. Surigao del Norte		
7. Tandag City		

Activity 2: Spotting Erroneous Coordinates

This activity will enable you to correct erroneous coordinates of the point.

Answer the questions asked. Write your answer in a separate sheet of paper.



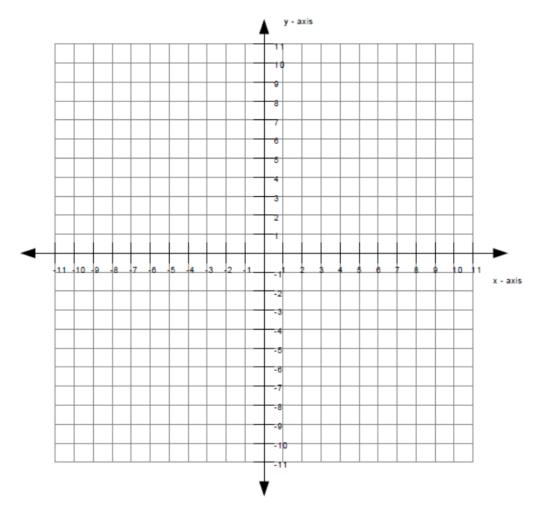
Questions:

- 1. Joey indicated that the Bayugan City can be found at coordinates $(-1\frac{1}{2},0)$. Do you agree with Joey? Why or why not?
- 2. Angelo insisted that the Butuan City can be found at coordinates (-1, -1). Do you agree with Angelo? Why?
- 3. Karen insisted that the Siargao Islands can be found at Quadrant I. Is Karen correct? Why?

Activity 3: Plot the Points

This activity will enable you to plot the points in the Cartesian plane given its coordinates.

Directions: Plot the following points in the Cartesian Plane then identify which quadrant or axis it belongs. Write your answer in a separate sheet of paper.



- 1. A(-8,4)
- 2. B(-2, -6)
- 3. C(5,5)
- 4. D(0, -8)
- 5. E(10, -3)

- 6. F(6,0)
- 7. G(-4, -4)
- 8. H(0,0)
- 9. I(5,1)
- 10. J(9, -7)

NOTE: When plotting a point in the Cartesian Plane, remember that the first number is for the horizontal axis and the second number is for the vertical axis. Therefore, make the first move either right or left in the x-axis then up or down in the y-axis.



What I Have Learned

Fill in the blanks of the appropriate element that would make the sentence correct. Write your answer in a separate sheet of paper.

1.	The Rectangular Coordinate System is also termed as in	
	honor of the French mathematician who is known as the	
	"Father of Modern Mathematics."	
2.	The Rectangular Coordinate Plane is composed of two perpendicular number	
	lines that meet at the intersection called and divide the plane into	
	four regions called	
3.	In an ordered pair, the first number is the x- coordinate which is also known	
	as the $___$ and the second number is the y – coordinate which is also	
	known as	
4.	The point falls in Quadrant I if it has signs (,), Quadrant II if (,),	
	Quadrant III if (,) and Quadrant IV if (,).	
5.	For more ease in plotting the points in the Cartesian Plane, start making	
	move from the origin either or in the x-axis then move or	
	in the v-axis.	



What I Can Do

Activity: Find the Hidden Shape

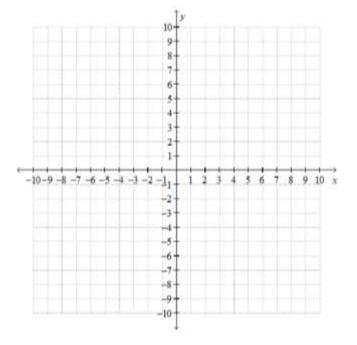
Plot the following ordered pairs in the Cartesian plane, connect the points, and identify the shape formed. Write your answer in a separate sheet of paper.

(Note: Connect the points in numerical order (order of the items). Don't forget to connect number 5 to number 1.)



2.
$$(4\frac{1}{2}, -5)$$

4.
$$(-4, -5)$$





Assessment

Choose the letter of the best answer. Write the chosen letter on a separate sheet of paper.

- 1. The point (9,-1) is an example of_____.
 - A. labels

C. fraction

B. numbers

D. ordered pair

- 2. Point (-7, -5) is located in which quadrant?
 - A. I

C. III

B. II

D. IV

- 3. What do you call the horizontal number line in the Cartesian plane?
 - A. x-axis

C. origin

B. y-axis

D. quadrant

- 4. When plotting the point (-8,1), which describes the movement along the x-axis and y-axis in the correct order?
 - A. 8 units right then 1 unit up
 - B. 8 units down then 1 unit left
 - C. 8 units left then 1 unit up
 - D.8 units up then 1 unit right

5.	In the quadrant l, the values of x, and y are always $_{}$, and $_{}$	
	respectively.	
	A. positive, positive	C. negative, negative
	B. positive, negative	D. negative, positive
б.	The coordinates for the origin in the coordinates	ordinate plane are?
	A. (0,1)	C. (1,1)
	B. (0,0)	D. (1,0)
7.	Which of the following is true about point (5, 5)?	
	A. It lies in x-axis	C. It lies in Quadrant I
	B. It lies in y-axis	D. It lies in Quadrant II
8.	Which of the following statements best	describes the origin?

- - A. The point contains positive and positive integers.
 - B. The point contains negative and negative integers.
 - C. The point contains positive and negative integers.
 - D. The point contains neither positive nor negative integers.

For items 9-12, refer to figure 1 at the right.

- 9. Which of the following is true about the points?
 - A. Point H lies in the x-axis
 - B. Point A has all positive coordinates.
 - C. Point E has all negative coordinates.
 - D. Point D and C are located in Quadrant II.
- 10. Which of the points lies in the x-axis? A. C

C. G

B.D

- D. H
- 11. Which points lie in quadrant III?
 - A. A

C. E

B. C

D. G

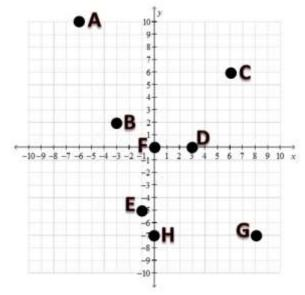


Figure 1

- 12. Point B has coordinates _____
 - A. (-3, 2)

C. (3, 2)

B.(-3,-2)

D. (3,-2)

For items 13 and 14, refer to Figure 2 at the right.

- 13. At what coordinate is the table located?
 - A. (0,5)

C. (5,0)

B. (0,-5)

- D. (-5,0)
- 14. At what quadrant is the ball located?
 - A. Quadrant I

C. Quadrant III

- B. Quadrant II
- D. Quadrant IV

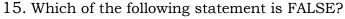


Figure 2

y-axis

x-axis

- A. Points that lie in Quadrant I has all positive signs.
- B. Points that lie in Quadrant III has all negative signs.
- C. Points that lie in Quadrant II has all positive signs.
- D. Points that lie in Quadrant IV has positive and negative signs.



Additional Activities

Activity: Our House

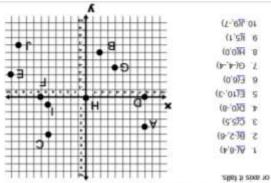
This activity will enable you to give the coordinates of the parts of your own houses.

Describe the location of each part of your house (e.g. areas in the house, etc.) by plotting them in a Cartesian Plane. Identify which point in the Cartesian Plane each part belongs. Assume that the center of your house is the origin. Draw and write your answer in a separate graphing paper.



Answer Key





Orection: Plot the following points in the Cartesian Plane then identify which quadrant or axis it falls:

Description: This activity will enable you to plot the points in the Cartesian Plane given its coordinaties.

ACTIVITY 6: PLOT THE POINTS

5 Yes

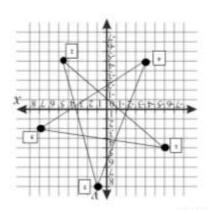
1 No, because Bayugan City is iocated at (0, -1±)

Activity 2: Spotting Erroneous Coordinates

SIXA/TNARIGALIO	COORDINATES	place
80	(0.1-)	spuele Dinagati Islands
IIIO	(1-,5-)	a holf lab resuph 1
SIXE-X	(0,r-)	S Cabadbaran Oity
110	(-3'3)	3. Sungao City
IIIO	(6-,r-)	ang yep uesinby in
AID	(68)	S Bissig City
SDIZ-A	(8,0)	e Sungao del Norte
SIXE-X	(0.5)	7. Tandag City

Activity 1: Wow Catagail





Directions: Plut fulliuming ordered pains in the Carlesian plane, connect the points, consist the points.

Activity: Find the Hidden Shape

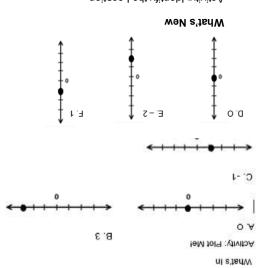


Z. By using (row number, column number), we say that Science Textbooks are at 3, 1) English textbooks are at (2, 2), Language textbooks are at (4, 3)

(S,1) .d

. a. (4,1)

Activity: Identify the Location



References

Abuzo, Emmanuel P., Bryant, Merden L., Cabrella, Jem Boy B., et. al (2013).Mathematics Grade 8 Learner's Module. pp. 109-123.. Philsports Complex, Meralco Avenue, Pasig City, Philippines. Book Media Press, Inc. & Printwell, Inc.

https://saylordotorg.github.io/text_elementary-algebra/s06-01-rectangular-coordinate-system.html Retrieval Date: December 22, 2019

For inquiries or feedback, please write or call:

Department of Education – Bureau of Learning Resource Ground Floor, Bonifacio Building, Deped Complex Meralco Avenue, Pasig City, Philippines 1600

Telefax. Nos.: (632) 8634-1072; 8634-1054; 8631-4985

Email Address: bld.lrqad@deped.gov.ph * blr.lrpd@deped.gov.ph